

MUNICIPAL DISTRICT OF TABER TABER FRINGE AREA LAND USE DISTRICT MAP

Bylaw No. 1722, January 13, 2004

With Amendments To And Including Bylaw 1733, October 12, 2004

With Amendments To And Including Bylaw 1764, March 13, 2007.

With Amendments To And Including Bylaw 1826, July 12, 2011


With Amendments To And Including Bylaw 1830, July 12, 2011

With Amendments To And Including Bylaw 1883, August 11, 2015.

With Amendments To And Including Bylaw 1885, September 8, 2015.

With Amendments To And Including Bylaw 1920, April 24, 2018.

LAND USE DISTRICTS

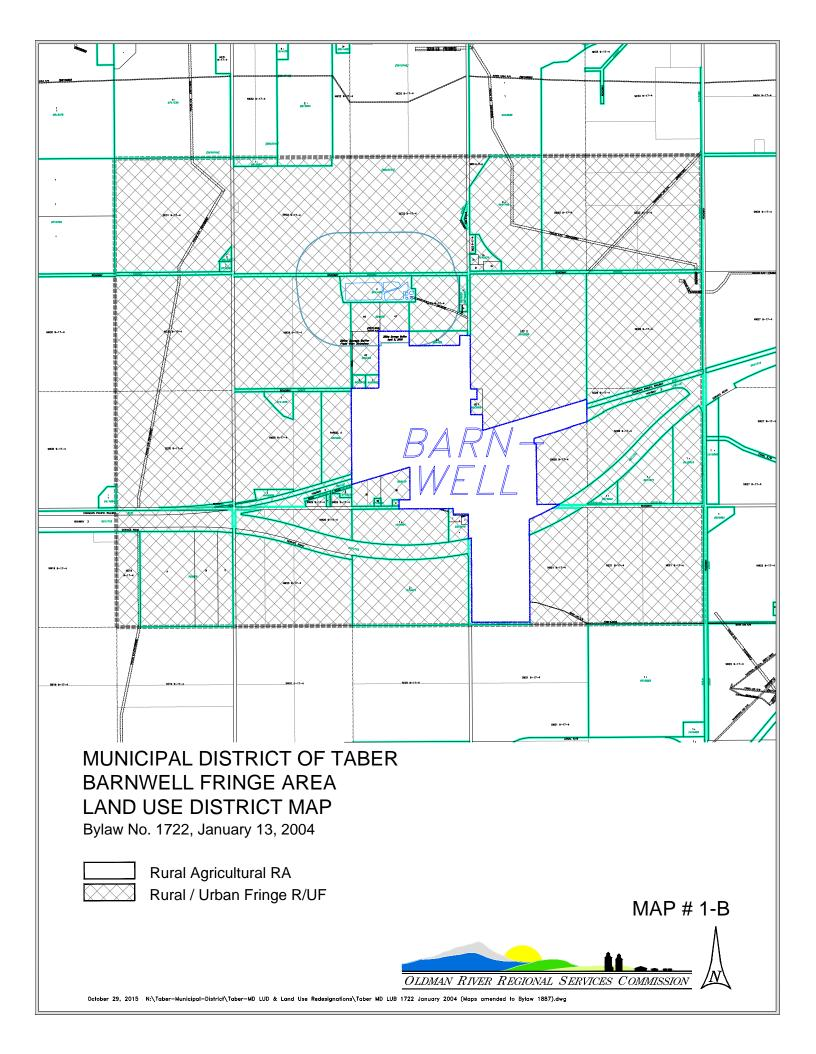


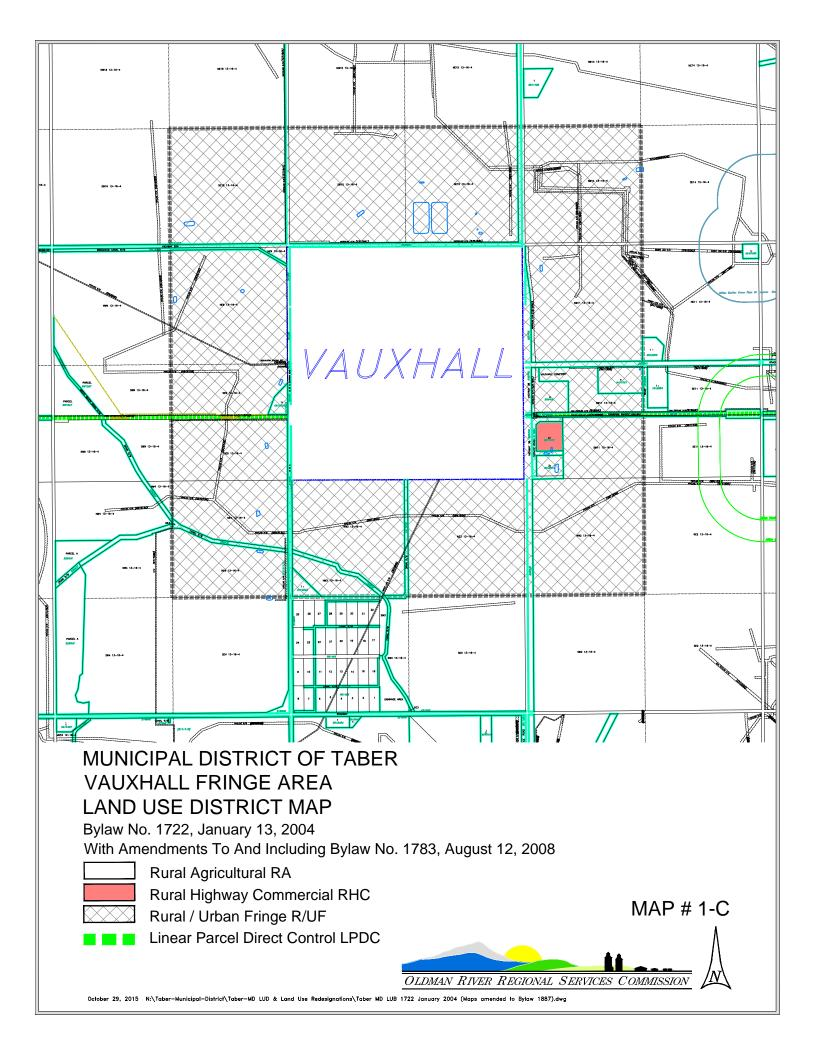
Rural Agricultural RA Hamlet Residential HR Grouped Country Residential GCR Rural / Urban Fringe R/UF Hamlet Commercial HC Grouped Rural Industrial GRI Direct Control DC Taber Municipal Park

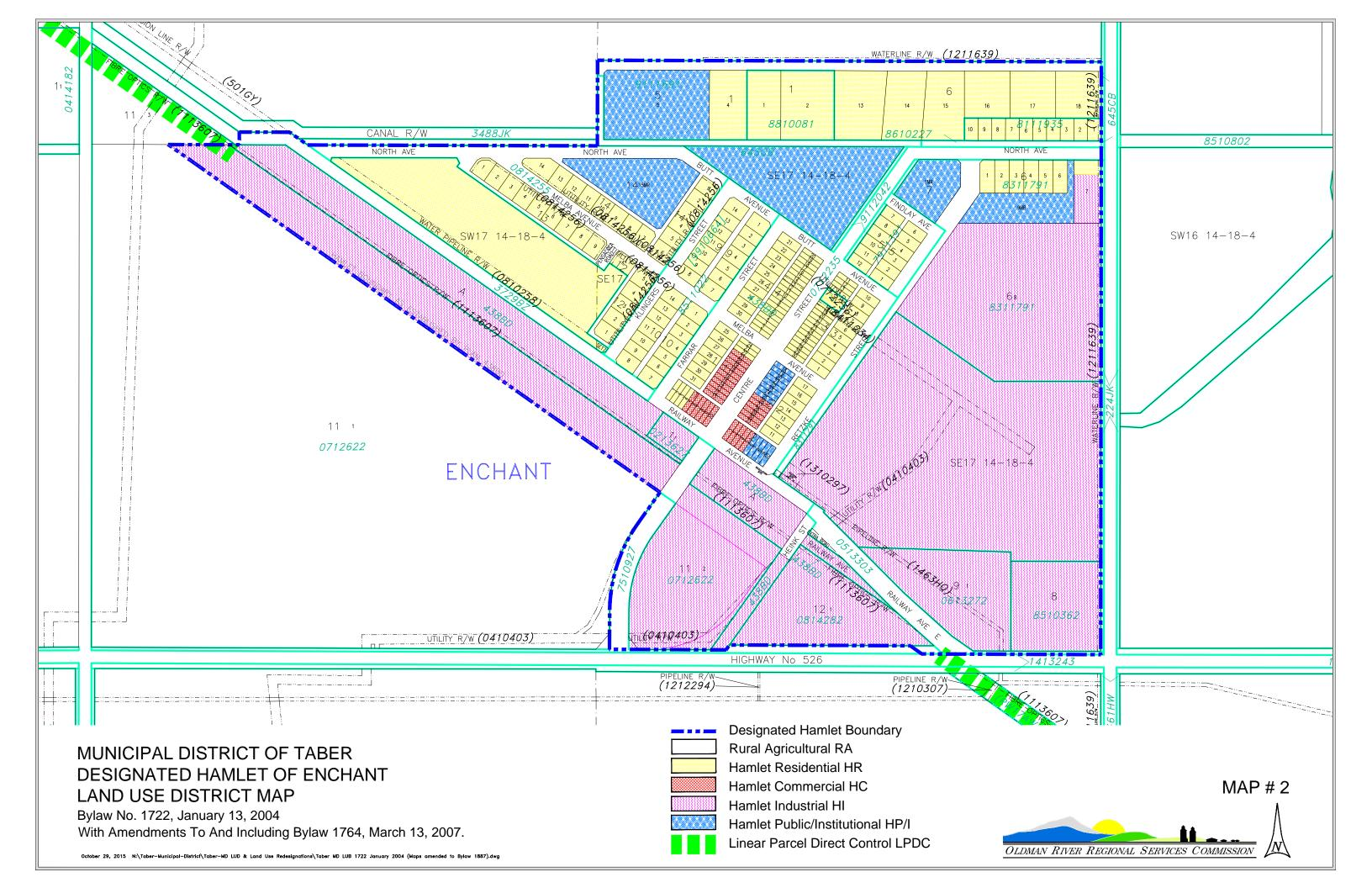


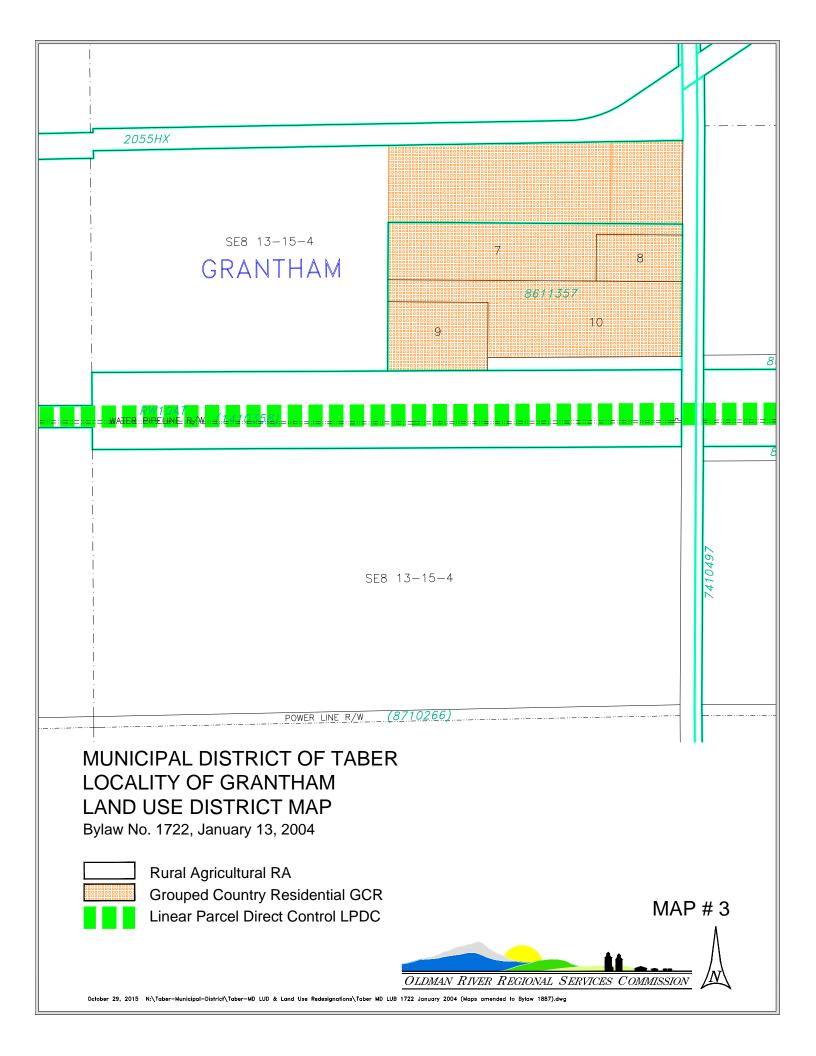
N

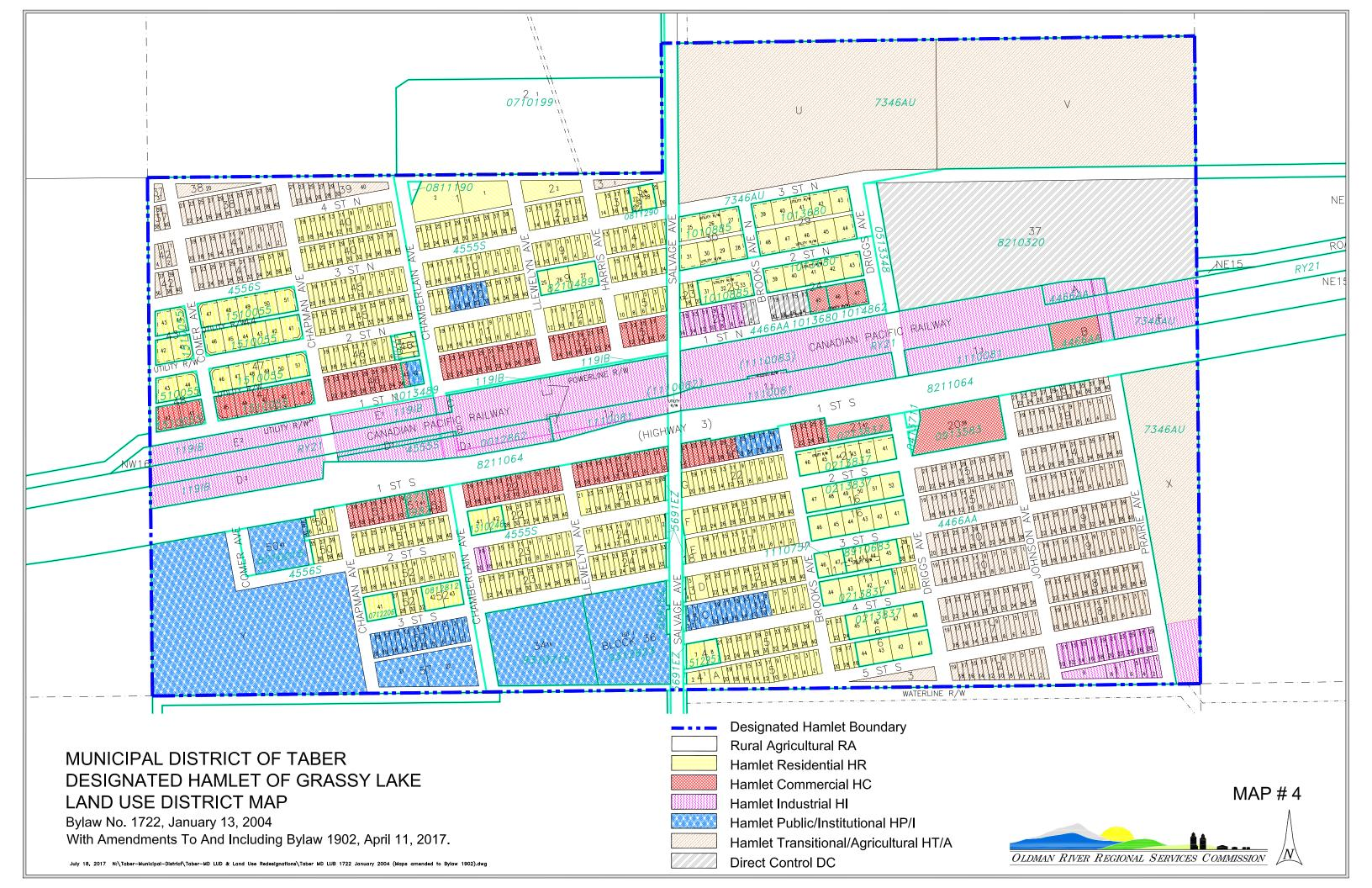
OLDMAN RIVER REGIONAL SERVICES COMMISSION

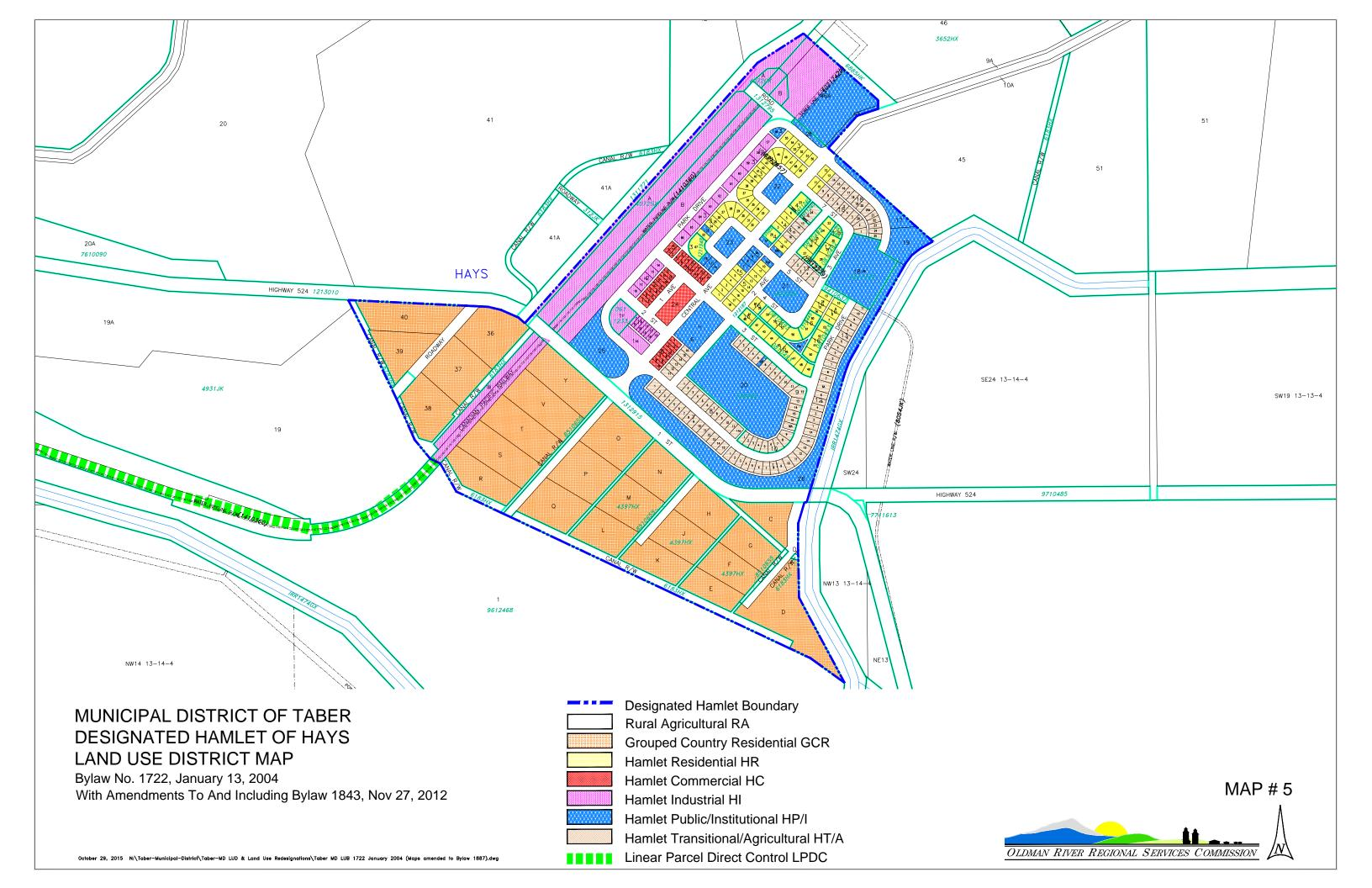


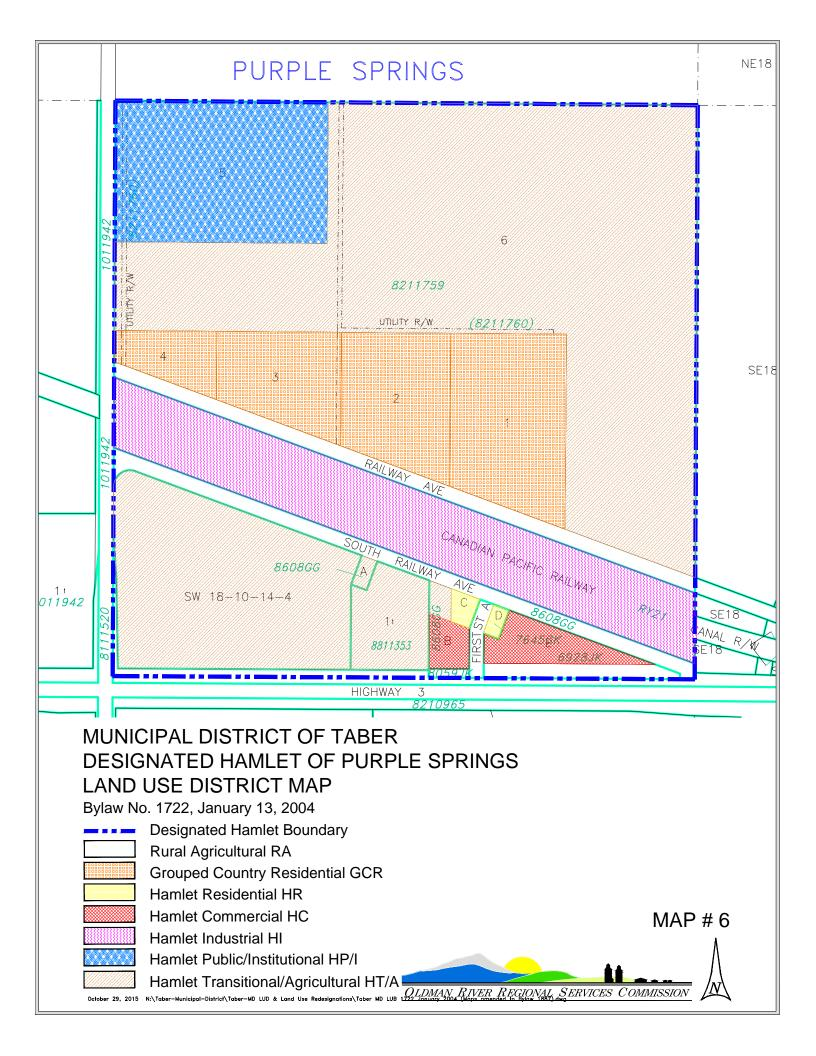


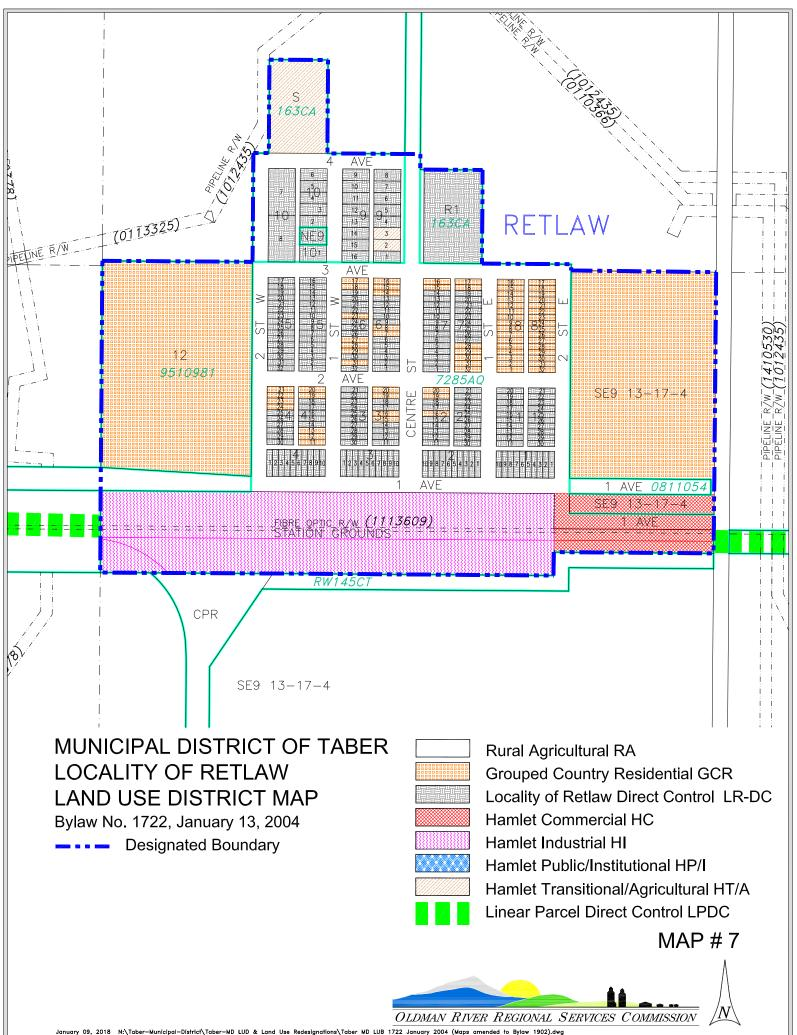




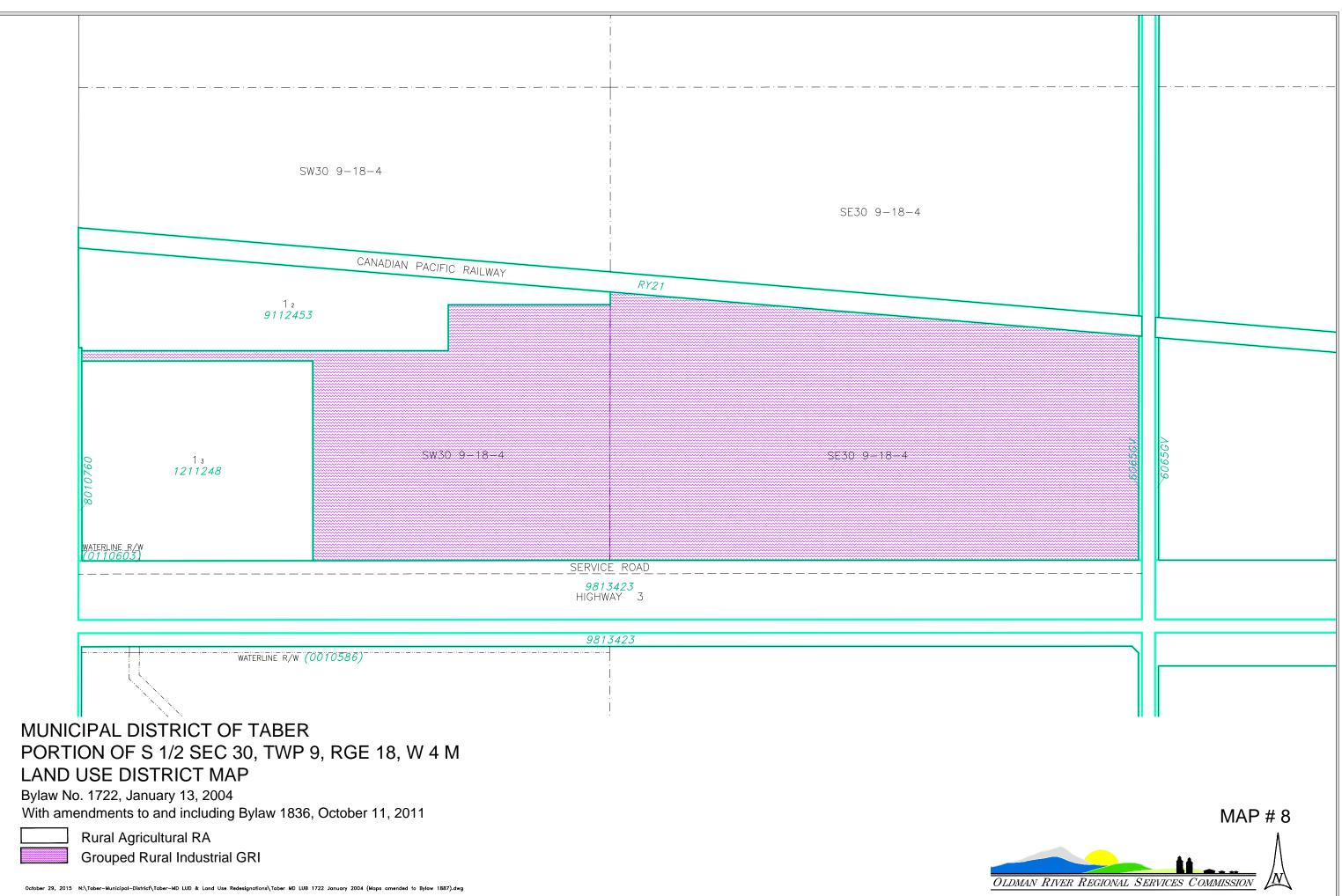


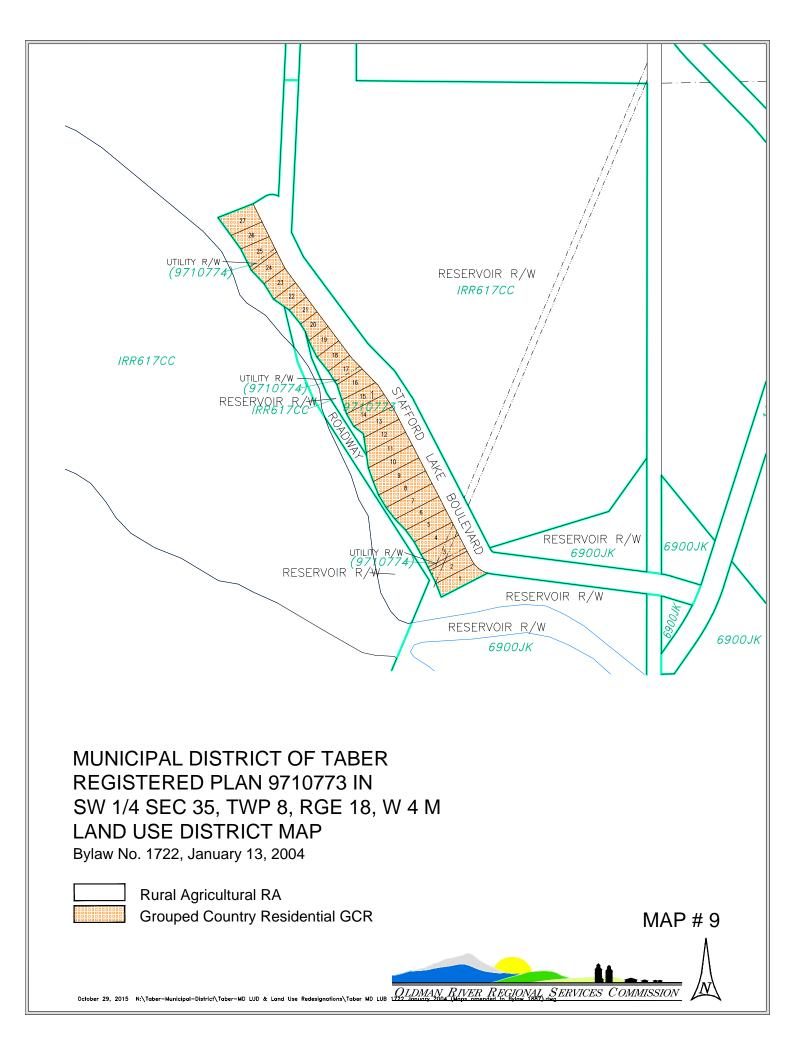


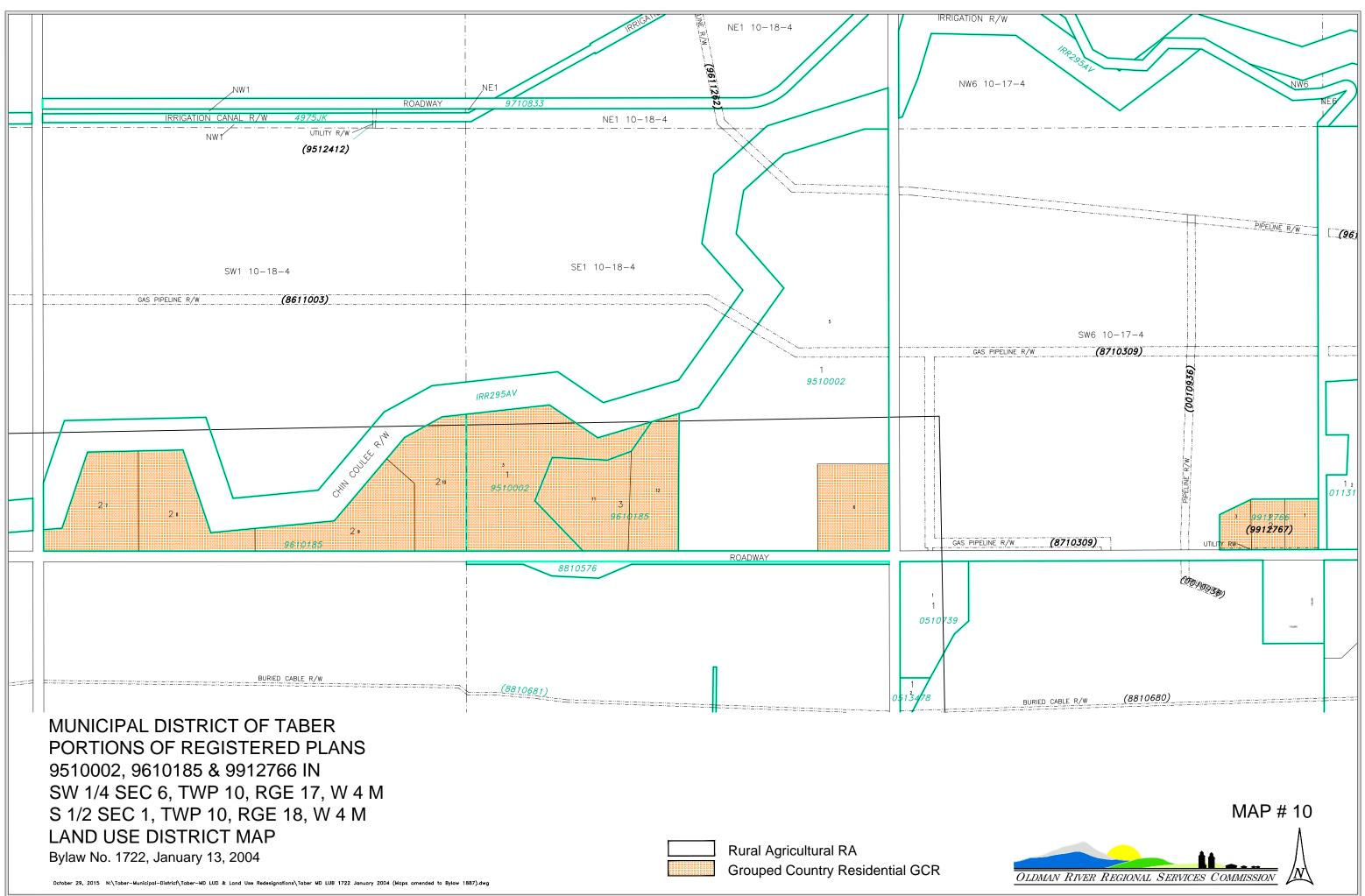


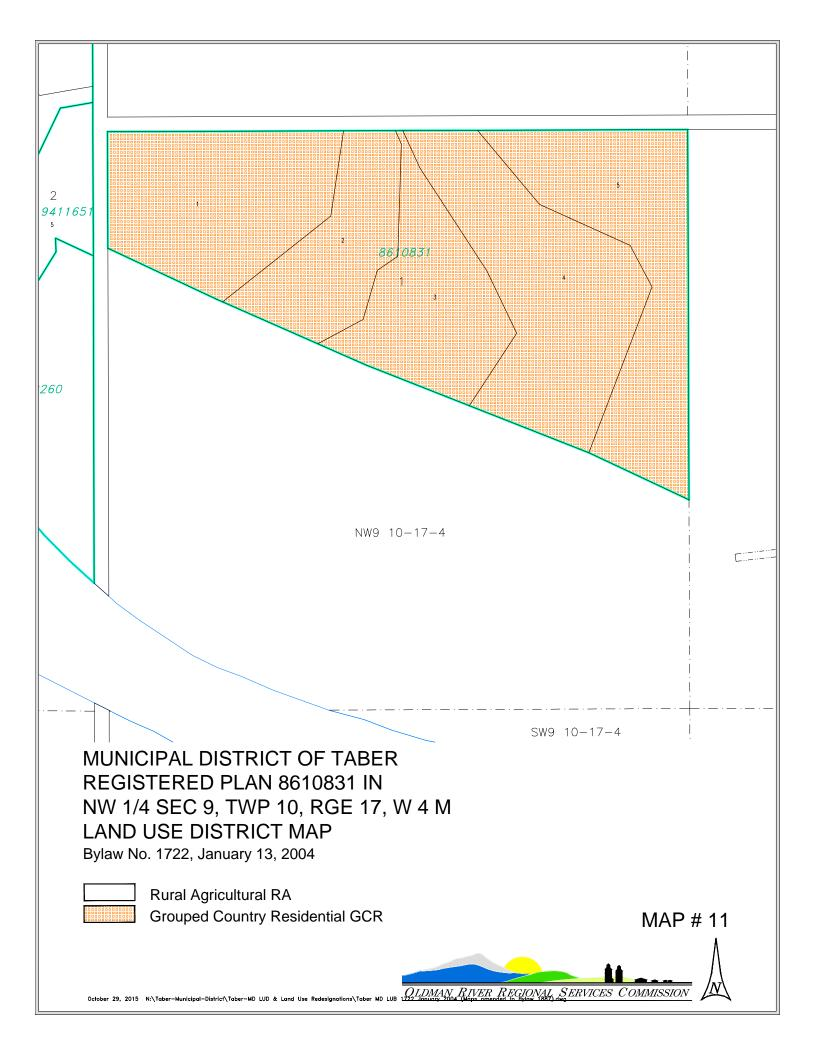


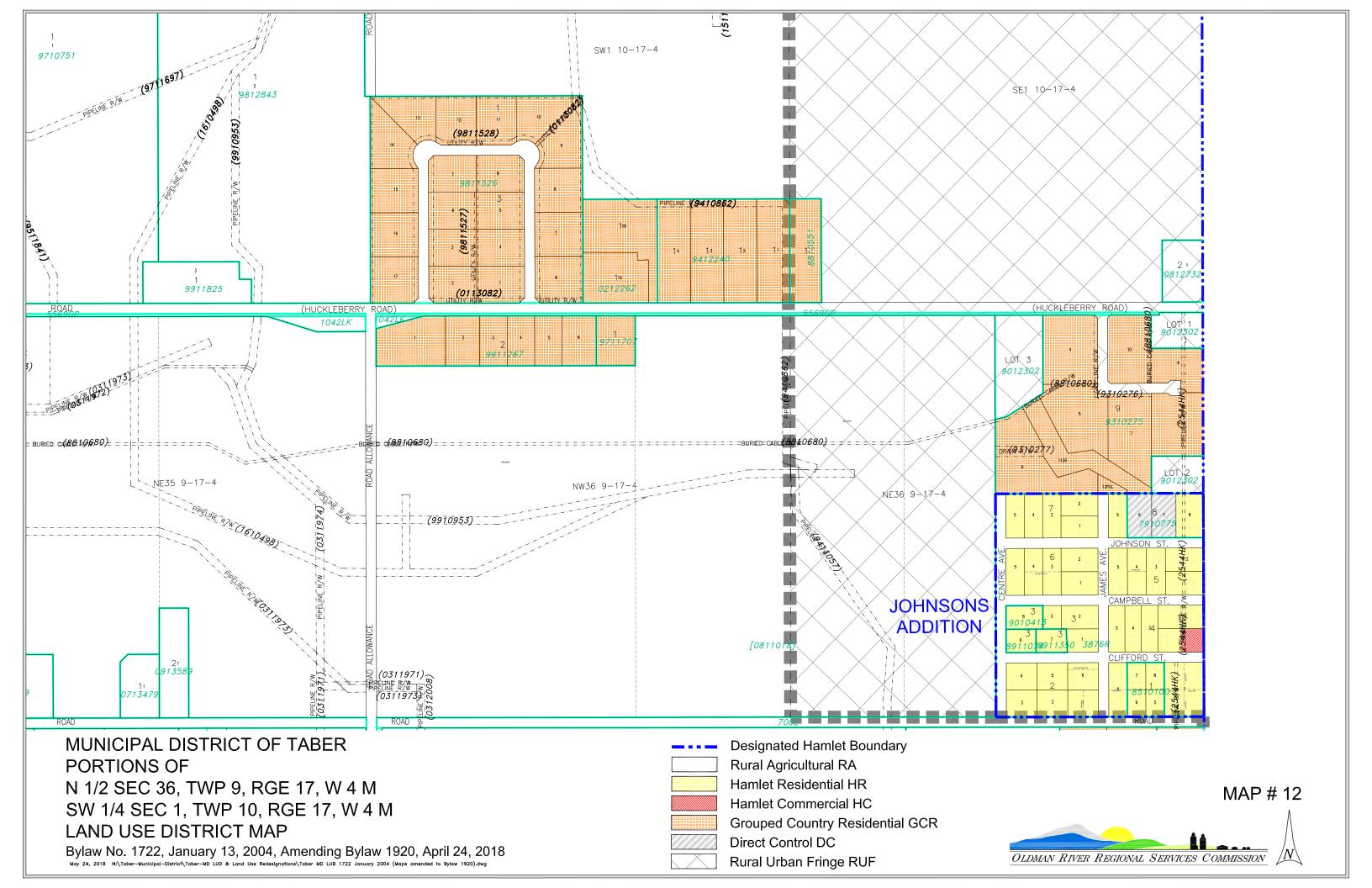
January 09, 2018 N:\Taber-Municipal-District\Taber-MD LUD & Land Use Redesignations\Taber MD LUB 1722 January 2004 (Maps amended to Bylaw 1902).dwg

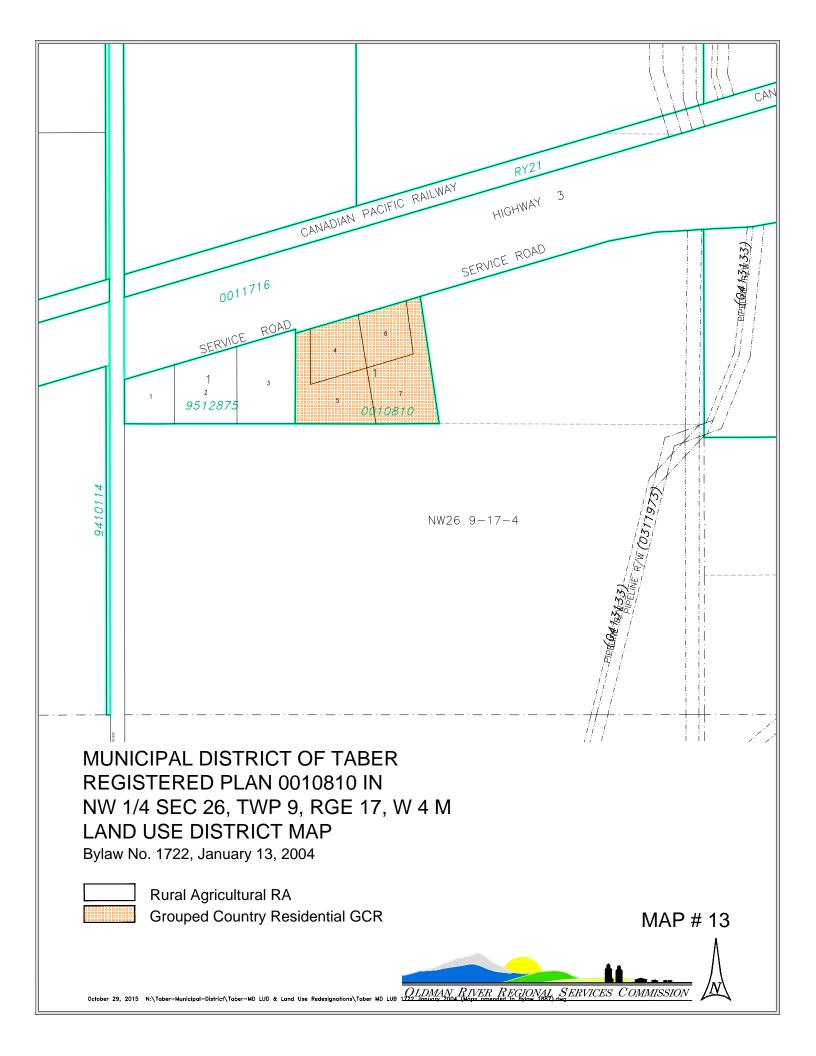














MUNICIPAL DISTRICT OF TABER REGISTERED PLAN 9012119, 9010935, 9410089 & 9912791 IN PORTIONS OF NE 1/4 SEC 17, NE 1/4 SEC 18, NW 1/4 SEC 20 & SW 1/4 SEC 29, TWP 10, RGE 16, W 4 LAND USE DISTRICT MAP

Bylaw No. 1722, January 13, 2004

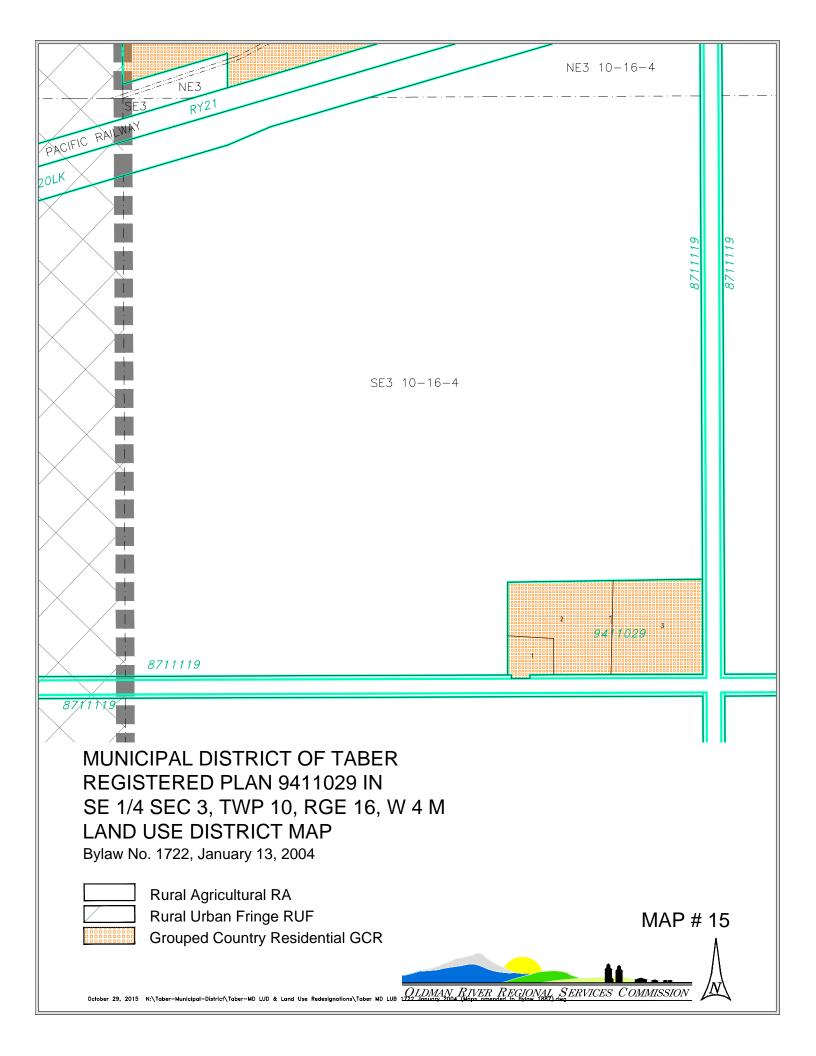


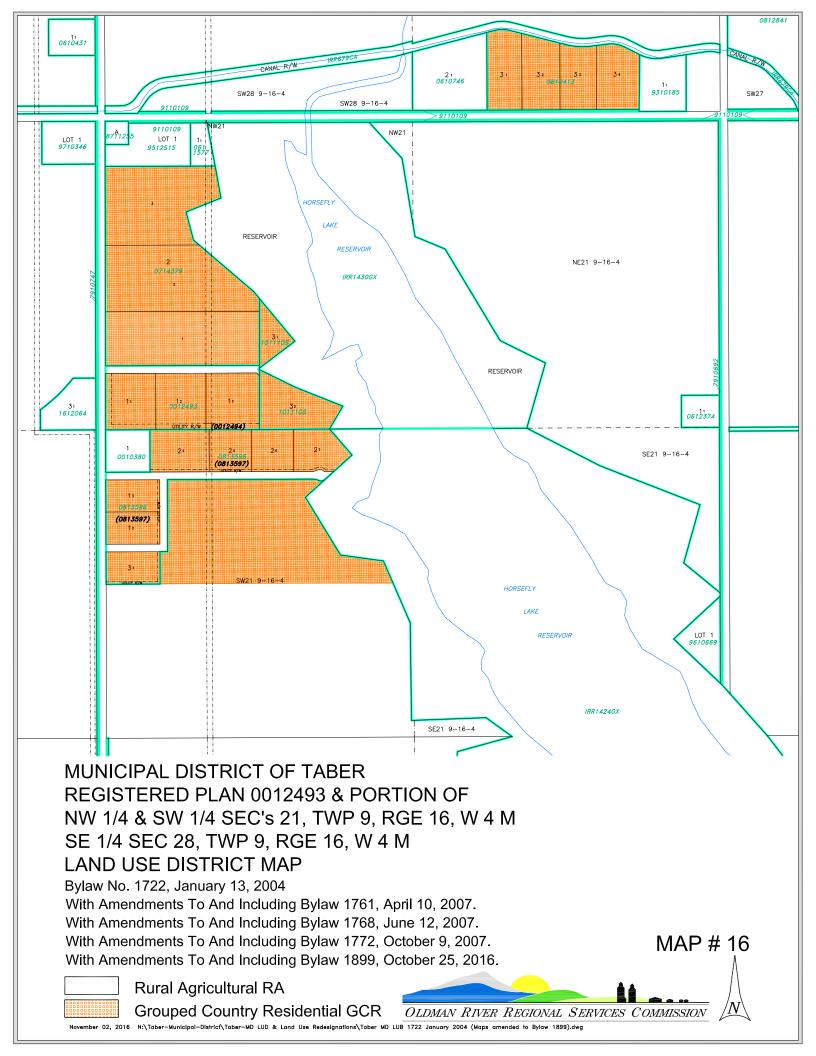
Rural Agricultural RA Rural Urban Fringe RUF

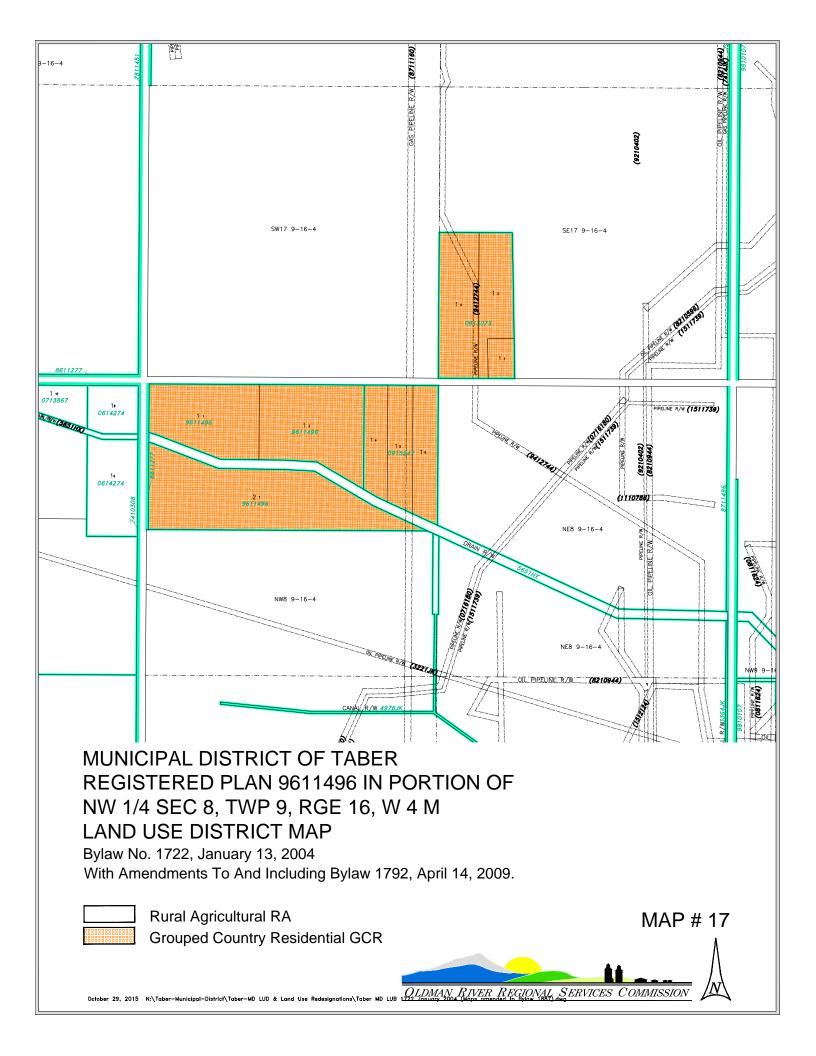
Grouped Country Residential GCR

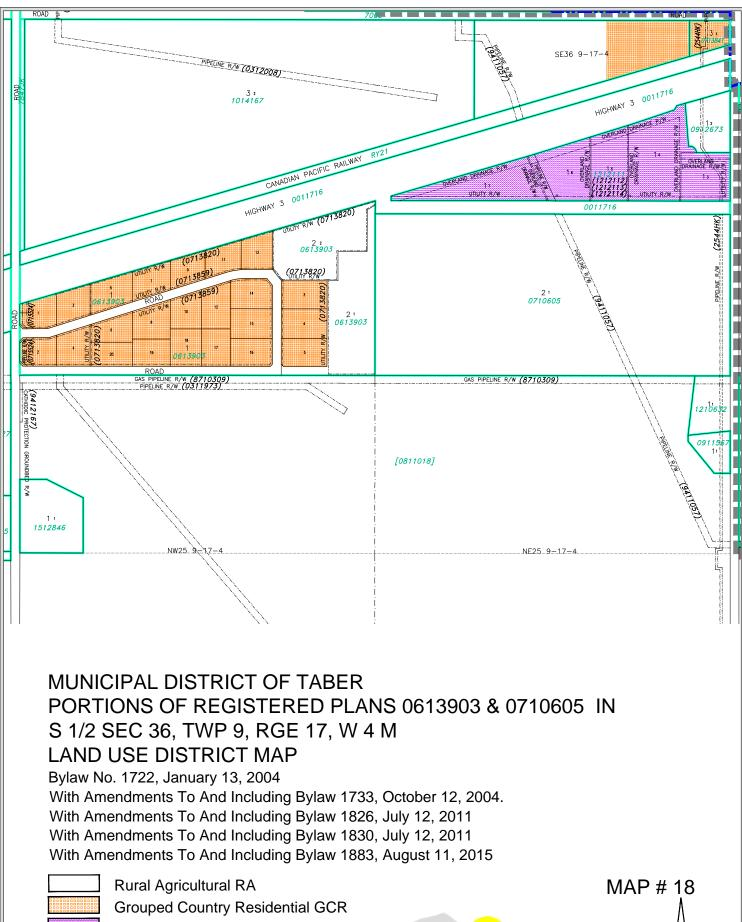
October 29, 2015 N:\Taber-Municipal-District\Taber-MD LUD & Land Use Redesignations\Taber MD LUB 1722 January 2004 (Maps amended to Bylaw 1887).dwg





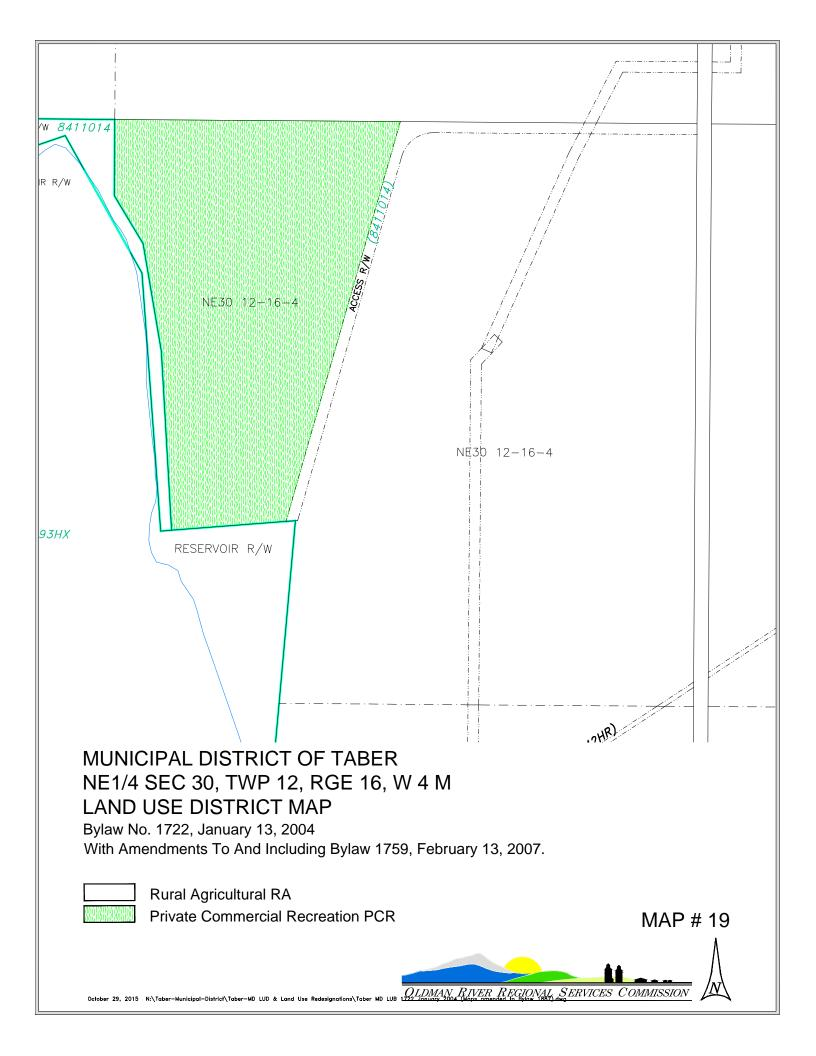


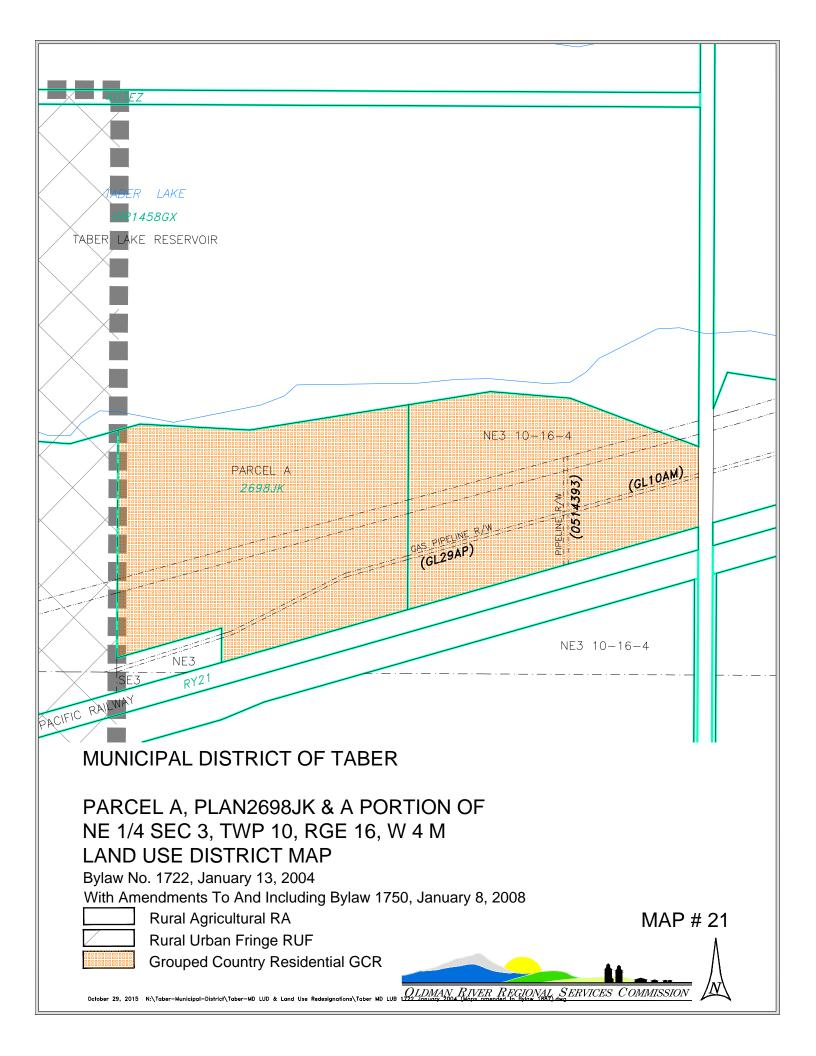


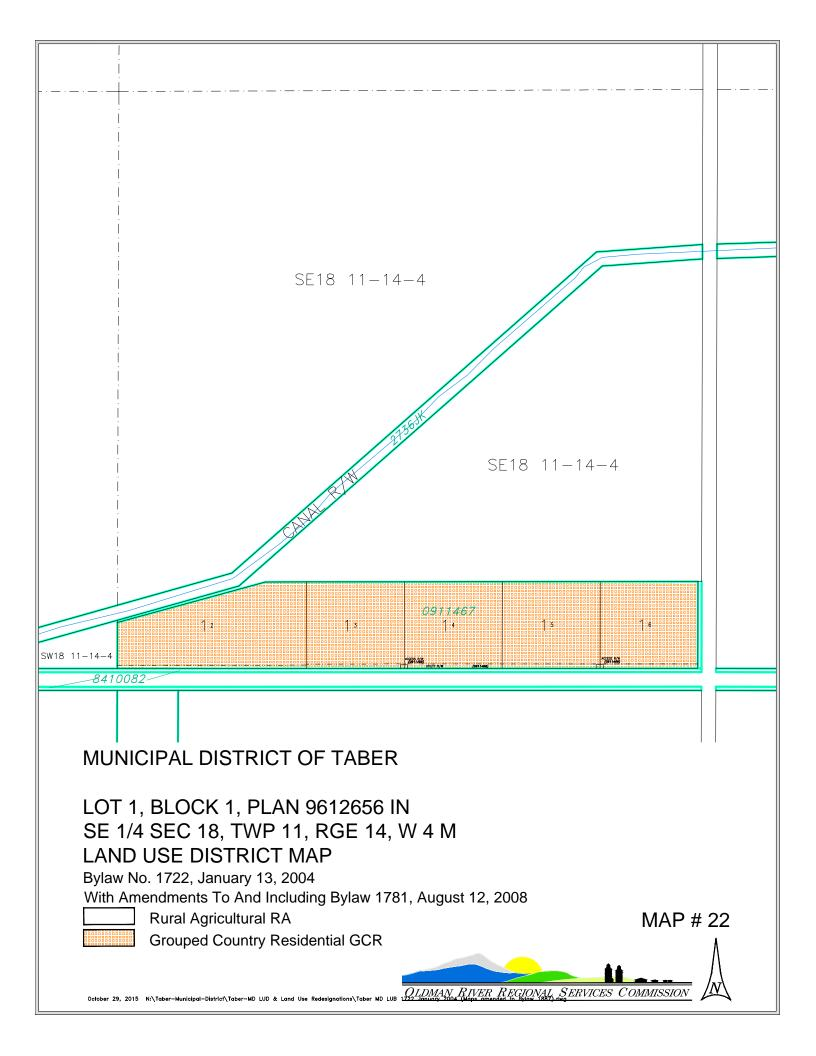


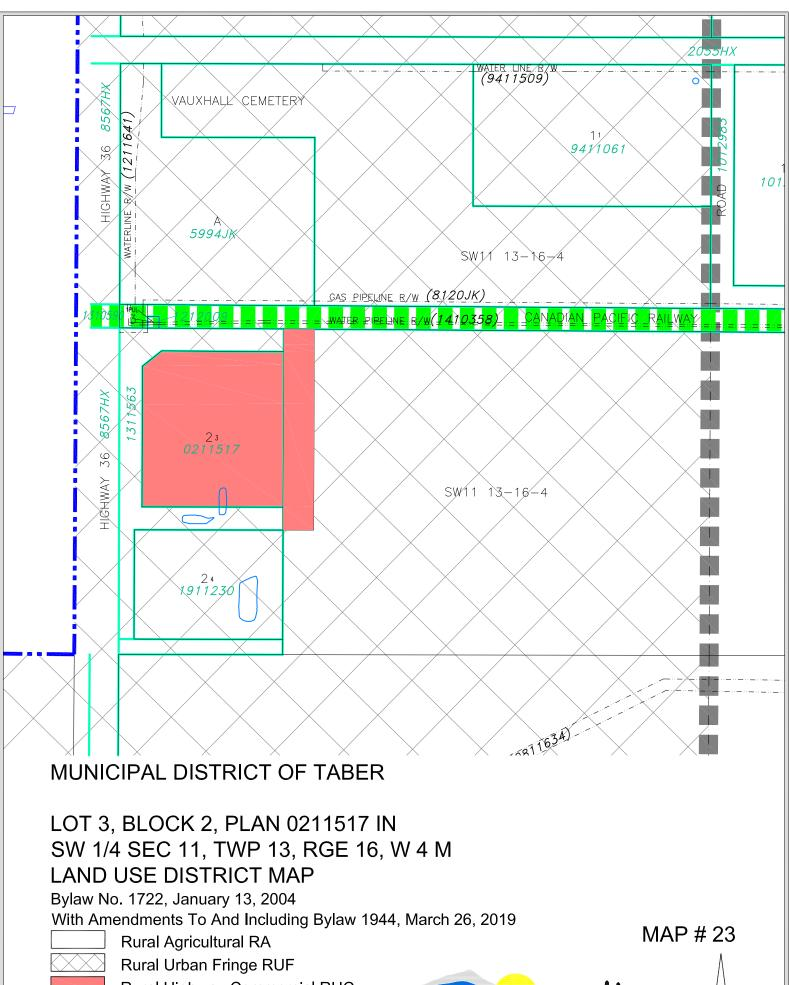
Grouped Rural Industrial GRI

OLDMAN RIVER REGIONAL SERVICES COMMISSION November 26, 2015 C:\User\user\appdata\loca\\temp\AcPublish_3772\ Taber MD LUB 1722 January 2004 (Waps amended to Bylaw 1887).dwg









Rural Highway Commercial RHC

Linear Parcel Direct Control LPDC

OLDMAN RIVER REGIONAL SERVICES COMMISSION November 04, 2019 N:\Taber-Municipal-District\Taber-MD LUD & Land Use Redesignations\ Taber MD LUB 1722 January 2004 (Maps amended to Bylaw 1920).dwg

